BCDCOG Park and Ride Study

Appendix A – Existing Site Survey



Inspected by: PT & RG

BCDCOG Park & Ride Study

Berkeley-Charleston-Dorchester Council of Governments

Location #0

Santee Cooper Park & Ride 1 Riverwood Drive Moncks Corner, SC 29461

Description:	Private lot located on Santee Cooper
property	

 Total Parking spaces 	10 used; 100 available
--	------------------------

2. Is Transit Service Available? yes

3. Who is the provider? <u>Tri-County Link</u>

4. How often?

5. Can parking lot be expanded? Additional spaces appear to be available

6. Is there a lease? No, Permission by Partnership

7. When does the lease expire?

8. Adjacent road AADT 11,400 (2016)

Deficiencies:

1.	Adequate radii for busses?	<u>yes</u>
2.	Lighting?	<u>yes</u>
3.	Convenient & accessible?	<u>yes</u>
4.	Upgrades needed?	<u>no</u>

Additional comments:

0.92 Acres

Commuter route - #1 Berkeley

4 - 30 minutes apart 5:30-8:20 am

6 - 30 minutes apart 3:30-6:40 pm

Commuter route - #3 Dorchester Santee Cooper

2 - 1:15 apart 6:40-820 am

Commuter route - #4 Berkeley Santee Cooper

2 - 1 hour apart 5:00-7:55 am

 $2 - 2 \frac{1}{2}$ hour apart 2:30-7:10 pm

Commuter route - #5 Berkeley Santee Cooper

2 - 1:05 hour apart 6:55-8:00 am

2 - 1:05 hour apart 5:00-6:55 pm





Site #0



BCDCOG Park & Ride Study

Berkeley-Charleston-Dorchester Council of Governments

Location #1
Berkeley County Park & Ride
1003 Highway 52

Moncks Corner, SC 29461

8. Adjacent road AADT

Inspected by: PT & RG

Description : Lot located on Berkeley County Administration property				
1.	Total Parking spaces	1 used; 42 available		
2.	Is Transit Service Available?	<u>yes</u>		
3.	Who is the provider?	Tri-County Link		
4.	How often?			
5.	Can parking lot be expanded?	Not needed		
6.	Is there an agreement? 5316/5317 Grant	Local Match FTA		
7.	When does the lease expire?			

18,500

Deficiencies:			
1.	Adequate radii for busses?	<u>yes</u>	
2.	Lighting?	<u>yes</u>	
3.	Convenient & accessible?	<u>yes</u>	
4.	Upgrades needed?	<u>no</u>	

Additional comments:

0.36 Acres

Parking and bus stop are far apart

Commuter route - #1 Berkeley

4 – 30 minutes apart 5:35-8:30 am

6 – 30 minutes apart 3:35-6:50 pm

Commuter route - #3 Dorchester Santee Cooper

2 - 1 hour 15 minutes apart 6:45-8:00 am

3 - 1 hour 20 minutes apart 3:40-6:20 pm





Site #1



Inspected by: PT & RG

BCDCOG Park & Ride Study

Berkeley-Charleston-Dorchester Council of Governments

Location #2

Goose Creek Park & Ride 303 N. Goose Creek Blvd. Goose Creek, SC 29445

Description: Private lot located on shopping center property

1. Total Parking spaces 10 used; 18 available

2. Is Transit Service Available? yes

3. Who is the provider? <u>Tri-County Link</u>

4. How often?

5. Can parking lot be expanded? yes

6. Is there a lease? No, permission of owner

7. When does the lease expire?

8. Adjacent road AADT 34,500

Deficiencies:

1. Adequate radii for busses? <u>yes</u>

2. Lighting? <u>no</u>

3. Convenient & accessible? <u>paved</u>

4. Upgrades needed? <u>yes</u>

Additional comments:

2 signs

Commuter route - #1 Berkeley 4 – 30 minutes apart 6:00-9:00 am

6 - 30 minutes apart 4:00-7:20 pm





Site #2



Inspected by: PT & RG

BCDCOG Park & Ride Study

Berkeley-Charleston-Dorchester Council of Governments

Location #3

Bonneau Town Hall Park & Ride 422 Municipal Lane Bonneau, SC 29431

Description:	Lot located on Bonneau	Town Hall
property		

1. Total Parking spaces <u>1 used; 10 available</u>

2. Is Transit Service Available? yes

3. Who is the provider? <u>Tri-County Link</u>

4. How often? _____

5. Can parking lot be expanded? _____

6. Is there a lease? <u>Proposed</u>

When does the lease expire?

8. Adjacent road AADT <u>12,700</u>

Deficiencies:

1. Adequate radii for busses? <u>yes</u>

2. Lighting? <u>nearby</u>

3. Convenient & accessible? <u>yes</u>

4. Upgrades needed? <u>yes</u>

Additional comments:

Commuter route - #4 Berkeley Santee Cooper

2 - 1 hour apart 5:15-6:15 am

2 - 2:30 apart 2:45-5:15 pm

Commuter route - #4 Berkeley Santee Cooper

2 - 2 1/2 hour apart 5:15-7:40 am

 $2 - 2 \frac{1}{2}$ hour apart 2:45-6:55 pm

Commuter route - #5 Berkeley Santee Cooper

1 – 6:40 am

1 - 6:35 pm





Site #3



Inspected by: PT & RG

BCDCOG Park & Ride Study

Berkeley-Charleston-Dorchester Council of Governments

Location #4

St Stephen IGA Store Park & Ride 3931 Byrnes Drive St Stephen, SC 29479

8. Adjacent road AADT

Description: Private lot located on shopping center

	perty	ted on snopping cente
1.	Total Parking spaces	0 used; 10 available
2.	Is Transit Service Available?	<u>yes</u>
3.	Who is the provider?	Tri-County Link
4.	How often?	
5.	Can parking lot be expanded?	Not needed
6.	Is there a lease?	<u>no</u>
7.	When does the lease expire?	

3,600

Deficiencies:

_ `		
1.	Adequate radii for busses?	<u>yes</u>
2.	Lighting?	<u>yes</u>
3.	Convenient & accessible?	<u>yes</u>
4.	Upgrades needed?	<u>no</u>

Additional comments:

Commuter route - #4 Berkeley Santee Cooper

2 - 1 hour apart 5:30-6:30 am

2 - 2:30 apart 3:00-5:30 pm

Commuter route - #4 Berkeley Santee Cooper

2 – 2 ½ hour apart 5:30-7:40 am

2 - 2 ½ hour apart 3:00-6:40 pm

Commuter route - #5 Berkeley Santee Cooper

1 - 6:30 am

2 - 55 min apart 5:30-6:25 pm





Site #4



BCDCOG Park & Ride Study

Berkeley-Charleston-Dorchester Council of Governments

Location #5

Ridgeville Town Hall Park & Ride 105 School Street Ridgeville, SC 29472

Description: Lot located on Ridgeville municipal and community service building property

 Total Parking spaces unk used; ' 	<u>10+ available</u>
--	----------------------

2. Is Transit Service Available? yes

3. Who is the provider? Tri-County Link

4. How often?

5. Can parking lot be expanded? maybe

6. Is there an agreement? <u>Local Match FTA</u> 5316/5317 Grant

7. When does the lease expire?

8. Adjacent road AADT 3,200

Deficiencies:

1. Adequate radii for busses? <u>Yes, gravel</u>

2. Lighting? <u>no</u>

3. Convenient & accessible? <u>Not visible</u>

4. Upgrades needed? <u>yes</u>

Additional comments:

Grass & gravel lot behind building. Not well marked but bathroom facilities are available.

Commuter route - #2 Dorchester 2 – 30 minutes apart 5:15-9:00 am 2 – 30 minutes apart 3:45-8:05 pm





Site #5



Inspected by: PT & RG

BCDCOG Park & Ride Study

Berkeley-Charleston-Dorchester Council of Governments

Location #6

Dorcheser County Park & Ride HWY 78 (Gahagan Road) @ Myers Pkwy Summerville, SC 29483

Description: Lot located on leased property				
1.	Total Parking spaces	9 used; 50+ available		
2.	Is Transit Service Available?	<u>yes</u>		
3.	Who is the provider?	Tri-County Link		
4.	How often?			
5.	Can parking lot be expanded?			
6.	Is there a lease? <u>Lease</u> (not included in documents pro	Agreement by CARTA ovided)		
7.	When does the lease expire?			

27,200

		es:	

Adjacent road AADT

1.	Adequate radii	for	busses?	<u>yes</u>
----	----------------	-----	---------	------------

2. Lighting? Yes (2)

3. Convenient & accessible? <u>yes</u>

4. Upgrades needed? _____

Additional comments:

1 bike; 1 officer; 9 cars

Commuter route - #2 Dorchester

5 - 30 minutes apart 5:45-8:30 am

5 – 30 minutes apart 4:20-7:35 pm

Commuter route - #3 Dorchester Santee Cooper

2 - 1:15 apart 6:05-8:00 am

2 – 1:20 apart 4:25-5:45

Commuter route - #6 Dorchester Connector

4 – 1 hour apart 6:00-9:55 am

3 – 1 hour apart 11:00 am-1:55 pm

4 - 1 hour apart 3:00-6:55 pm

Commuter route - Dorchester Connector Shuttle to Trident Medical Center

6 - 1 hour apart 9:00 am - 2:00 pm





Site #6



Inspected by: PT & RG

BCDCOG Park & Ride Study

Berkeley-Charleston-Dorchester Council of Governments

Location #7

Oakbrook Park & Ride 10040 Dorchester Road Summerville, SC 29485

Description: Private lot located on shopping center property

1.	Total Parking spaces	50+ used; 100+
	<u>available</u>	

Is Transit Service Available? <u>yes</u>

3. Who is the provider? <u>CARTA</u>

4. How often? _____

5. Can parking lot be expanded? _____

6.	Is there a lease?	Lease Agreement by CARTA
	for \$1	

7. When does the lease expire? One year no use or 60 days written notice

8. Adjacent road AADT <u>28,300</u>

Deficiencies:

1.	Adequate radii for busses?	<u>yes</u>
2.	Lighting?	<u>yes</u>
3.	Convenient & accessible?	<u>yes</u>
4.	Upgrades needed?	<u>no</u>

Additional comments:

75 spaces included in agreement with John & Linda Derbyshire.

Signs attached to light poles. Appears to be heavily used. This agreement is with Money Man pawn shop.

At nearby Ladson Oakbrook Shopping Center there appears to be an informal park & ride. In an underutilized lighted area there were 25+ work type vehicles with out of state tags.





Site #7



Inspected by: PT & RG

BCDCOG Park & Ride Study

Berkeley-Charleston-Dorchester Council of Governments

Location #8

K-Mart N Charleston Park & Ride or (Rivers Avenue Park & Ride) 8571 Rivers Avenue North Charleston, SC 29406

Description:	Private lot located on K-Mart property

1. Total Parking spaces <u>lot full; 200+ spaces</u>

2. Is Transit Service Available? yes

3. Who is the provider? CARTA & Tri-County Link

4. How often?

5. Can parking lot be expanded? _____

6. Is there a lease? Short term lease near Velocity Sports

7. When does the lease expire? _____

8. Adjacent road AADT 63,900

Deficiencies:

1.	Adequate radii for busses?	<u>yes</u>
2.	Lighting?	<u>yes</u>
3.	Convenient & accessible?	<u>yes</u>
4.	Upgrades needed?	<u>n/a</u>

Additional comments:

Purchase of 5.56 acres underway for lot next to Texas Roadhouse. Is that large enough? How many spaces? Signalized intersection into highway makes this location very convenient. Existing is poorly signed.

Commuter Route - #1 Berkeley

4 - 30 minutes apart 6:06-8:10 am

6 - 30 minutes apart 4:40-7:15 pm

TriCounty Link Bus Routes B102 & D305 weekdays CARTA Route 10 daily





Site #8



<u>no</u>

BCDCOG Park & Ride Study

Berkeley-Charleston-Dorchester Council of Governments

Location #9

Citadel Mall Park & Ride 2070 Sam Rittenberg Blvd Charleston, SC 29407

Description: Private lot located on Citadel Mall property

1.	Total Parking spaces	75+ used; 100+
	<u>available</u>	

Is Transit Service Available? <u>yes</u>

3. Who is the provider? CARTA & Tri-County Link

4. How often?

5. Can parking lot be expanded? _____

6. Is there a lease? No, permission of owner

7. When does the lease expire?

8. Adjacent road AADT <u>11,000</u>

Deficiencies:

1.	Adequate radii for busses?	<u>yes</u>
2.	Lighting?	<u>yes</u>
3.	Convenient & accessible?	<u>yes</u>

Additional comments:

Upgrades needed?

Nice bus shelter, benches and trash cans. Near to mall food

TriCounty Link Bus Routes C201, C204 Blue & C204 Green weekdays

CARTA Routes 30, 301, 32, 33, XP2, daily





Site #9



Inspected by: PT & RG

BCDCOG Park & Ride Study

Berkeley-Charleston-Dorchester Council of Governments

Location #10

Walmart James Island Park & Ride 1231 Folley Road Charleston, SC 29412

Description:	Private lot located on	Walmart property
--------------	------------------------	------------------

1.	Total Parking spaces	25+ used; 50+ available

2. Is Transit Service Available? yes

3. Who is the provider? <u>CARTA</u>

4. How often?

5. Can parking lot be expanded? _____

6. Is there a lease? No, permission of owner

7. When does the lease expire? _____

8. Adjacent road AADT 25,900

Deficiencies:

1.	Adequate radii for busses?	<u>yes</u>
----	----------------------------	------------

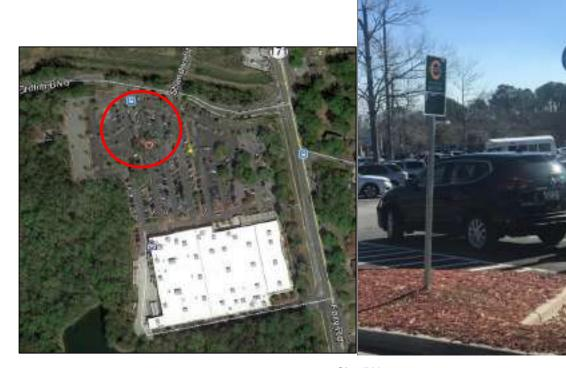
2. Lighting & cameras? <u>yes</u>

3. Convenient & accessible? <u>ves</u>

4. Upgrades needed? yes (signing)

Additional comments:

Walmart lot was full and there were no signs for the park & ride. Located a bus stop sign facing a minor direction. Towing signs posted so it could discourage park & ride users.



Site #10



Inspected by: PT & RG

BCDCOG Park & Ride Study

Berkeley-Charleston-Dorchester Council of Governments

Location #11

2.

Wando Crossing Walmart Park & Ride 1551 Johnnie Dodds Blvd Mt. Pleasant, SC 29464

Description: Private lot located on Wando Crossing shopping center Walmart property

1.	Total Parking spaces	15 used; 50+ available

3. Who is the provider? <u>CARTA & Tri-County Link</u>

Is Transit Service Available? yes

4. How often?

5. Can parking lot be expanded? _____

6. Is there a lease? No, permission of owner

7. When does the lease expire? _____

8. Adjacent road AADT 44,600

Deficiencies:

Adequate radii for busses?	<u>yes</u>
Lighting & cameras?	<u>yes</u>
Convenient & accessible?	<u>yes</u>
Upgrades needed?	<u>yes</u>
	Lighting & cameras? Convenient & accessible?

Additional comments:

Shopping center lot was full. Yellow pavement markings in the area of the park & ride.

TriCounty Link Bus Route C203 weekdays





Site #11



BCDCOG Park & Ride Study

Berkeley-Charleston-Dorchester Council of Governments

Location #12 Walmart Mt Pleasant Park & Ride 3000 Proprietors Pl

Mt Pleasant, SC 29466

Description: Private lot located on Santee Cooper property

1. Total Parking spaces <u>unknown</u>

2. Is Transit Service Available? yes

3. Who is the provider? CARTA & Tri-County Link

4. How often? _____

5. Can parking lot be expanded? _____

6. Is there a lease? No, permission of owner

7. When does the lease expire? _____

8. Adjacent road AADT 38,600

Deficiencies:

Adequate radii for busses?

2. Lighting?

3. Convenient & accessible?

4. Upgrades needed? ______

Additional comments:

No signing. We were unable to identify park & ride area or potential users.





Site #12



Yes but not

Inspected by: PT & RG

BCDCOG Park & Ride Study

Berkeley-Charleston-Dorchester Council of Governments

Location #13

Waggoner County Services Building Park & Ride 201 County Road S-18-41 St. George, SC 29477

Description:	Lot located on Dorchester County
property	

1. T	Total Parking spaces	4 used; 20+ available
------	----------------------	-----------------------

Is Transit Service Available? yes

3. Who is the provider? **Tri-County Link**

How often? 4. weekdays

5. Can parking lot be expanded? no

6. Is there a lease? No

7. When does the lease expire?

8. Adjacent road AADT 900

Deficiencies:

1.	Adequate radii for busses?	<u>yes</u>
2.	Lighting?	<u>yes</u>

Convenient & accessible? well marked

Upgrades needed? <u>yes</u>

Additional comments:

Gravel lot with gazebo. One bike. Lot is located in a neighborhood area but no sidewalk to encourage pedestrian use.

Commuter route - #6 Dorchester Connector

4 – 1 hour apart 6:00-9:55 am

3 – 1 hour apart 11:00 am-1:55 pm

4 – 1 hour apart 3:00-6:55 pm





Site #13



Inspected by: PT & RG

BCDCOG Park & Ride Study

Berkeley-Charleston-Dorchester Council of Governments

Location #14
Woodland High Sc

Woodland High School Park & Ride 4128 Highway 78 Dorchester, SC 29437

Description: Lot located on school property			
1.	Total Parking spaces	unknown	
2.	Is Transit Service Available?	<u>yes</u>	
3.	Who is the provider?	Tri-County Link	
4.	How often?		
5.	Can parking lot be expanded?	Space available	
6.	Is there a lease?	<u>No</u>	
7.	When does the lease expire?		
8.	Adjacent road AADT	6,700	

_	•				i
l 1	Δt			\sim 1	es:
┙	CI	ı	ᄗ	IUI	CO.

1.	Adequate radii for busses?	<u>ves</u>
2.	Lighting?	<u>yes</u>
3.	Convenient & accessible?	<u>yes</u>
4.	Upgrades needed?	<u>yes</u>

Additional comments:

Sign for Link located on US 78. However, no spaces or area for the park & ride were identified on the property.

Commuter route - #6 Dorchester Connector

4 – 1 hour apart 6:24-9:44 am

3 – 1 hour apart 11:24 am-1:44 pm

4 – 1 hour apart 3:24-6:44 pm





Site #14



BCDCOG Park & Ride Study

Berkeley-Charleston-Dorchester Council of Governments

Location #15

Dorchester County Maintenance Park & Ride 2120 East Main Street, Dorchester, SC 29437

Description:	Lot located on Dorchester Count	
property		

1. Total Parking spaces <u>3 used; 11 available</u>

2. Is Transit Service Available? yes

3. Who is the provider? <u>Tri-County Link</u>

4. How often?

Can parking lot be expanded? _____

6. Is there a lease? No

7. When does the lease expire?

8. Adjacent road AADT 8,400

Deficiencies:

1.	Adequate radii for busses?	<u>n/a</u>
2.	Lighting?	<u>no</u>
3.	Convenient & accessible?	<u>yes</u>
4.	Upgrades needed?	ves

Additional comments:

Parking permitted outside of fence and in r/w area. Gazebo provided.

Commuter route - #6 Dorchester Connector

4 - 1 hour apart 6:29-9:40 am

3 – 1 hour apart 11:29 am-1:40 pm

4 – 1 hour apart 3:29-6:40 pm





Site #15



Inspected by: PT & RG

BCDCOG Park & Ride Study

Berkeley-Charleston-Dorchester Council of Governments

Location #16 Kings Mini Stop Park & Ride 2508 Highway 78 Dorchester, SC 29437

Description: Private lot located on store property **Total Parking spaces** Is Transit Service Available? 3. Who is the provider? **Tri-County Link** 4. How often? 5. Can parking lot be expanded? _____ 6. Is there a lease? No When does the lease expire? _____ 7. 8. Adjacent road AADT 5,800

Deficiencies:		
1.	Adequate radii for busses?	<u>no</u>
2.	Lighting?	<u>ves</u>
3.	Convenient & accessible?	<u>no</u>
4.	Upgrades needed?	<u>yes</u>

Additional comments:

Located in used car lot across the street from the Kings mini mart. Picnic table provided. Most users walk or are dropped off (from mini mart clerk). Unpaved and it does not appear that parking is provided.

Commuter route - #6 Dorchester Connector

4 – 1 hour apart 6:27-9:35 am

3 – 1 hour apart 11:27 am-1:32 pm

4 – 1 hour apart 3:27-6:32 pm





Site #16



BCDCOG Park & Ride Study

Berkeley-Charleston-Dorchester Council of Governments

Location #17

52 Station Williamsburg County Park & Ride 2700 S Williamsburg County Hwy, Greeleyville, SC 29056

Description: Private lot located on store propert		
1.	Total Parking spaces	7 used; 20 available
2.	Is Transit Service Available?	<u>yes</u>
3.	Who is the provider?	Tri-County Link
4.	How often?	
5.	Can parking lot be expanded?	
6.	Is there a lease?	<u>No</u>
7.	When does the lease expire?	
8.	Adjacent road AADT	<u>2,600 & 3,600</u>

Deficiencies:		
1.	Adequate radii for busses?	<u>yes</u>
2.	Lighting?	<u>yes</u>
3.	Convenient & accessible?	<u>yes</u>
4.	Upgrades needed?	<u>maybe</u>
Additional comments:		

Additional comments:

No signs for lot provided. Parking allowed in the gravel area. Spoke with driver.





Site #17



Inspected by: PT & RG

BCDCOG Park & Ride Study

Berkeley-Charleston-Dorchester Council of Governments

Location #18

Festival Centre Park & Ride 5101 Ashley Phosphate Road North Charleston, SC 29418

Description: Private lot located on Festival Centre shopping center property

1.	Total Parking spaces available	23 used; 50-100
2.	Is Transit Service Available?	<u>yes</u>
3.	Who is the provider?	CARTA
4.	How often?	

- 5. Can parking lot be expanded? <u>ample parking available</u>
- 6. Is there a lease? Yes
- 7. When does the lease expire? Do not have copy of signed lease (2 years)
- 8. Adjacent road AADT <u>37,300</u>

Deficiencies:

Additional comments:

Initial fee \$7,500 for year, option \$7,875 for 24 months.

Locate behind the Burger King. Marked with sign and trash can provided.





Site #18



BCDCOG Park & Ride Study

Berkeley-Charleston-Dorchester Council of Governments

Location #NEW

How often?

4.

Vocational Rehiilitation Park & Ride 2954 South Live Oak Drive Moncks Corner, SC 29461 Survey date: Inspected by:

Description: Private lot located on Vocational school property bus stop only – not listed as a park & ride!				
Total Parking spaces				
Is Transit Service Available?	<u>yes</u>			
Who is the provider?	Tri-County Link			
	erty bus stop only – not listed a Total Parking spaces Is Transit Service Available?			

- Can parking lot be expanded? _____
- 6. Is there a lease?
- 7. When does the lease expire?
- 8. Adjacent road AADT <u>21,000</u>

Deficiencies:

- 1. Adequate radii for busses?
- 2. Lighting?
- 3. Convenient & accessible?
- 4. Upgrades needed?

Additional comments:

Bus stop not listed as a park & ride. Commuter route - #3 Dorchester Santee Cooper 2 - 1:25 apart 3:00-5:10 pm





Site #NEW



BCDCOG Park & Ride Study

Berkeley-Charleston-Dorchester Council of Governments

Location #NEW

Santee Cooper Cross Generating Station 553 Cross Station Road Pineville, SC 29468 Survey date: Inspected by:

Description:	bus stop only – not listed as a park &
ride gated facility fo	r Santee Cooper

- 2. Is Transit Service Available? yes
- 3. Who is the provider? <u>Tri-County Link</u>
- 4. How often? _____
- 5. Can parking lot be expanded? _____
- 6. Is there a lease?
- 7. When does the lease expire? _____
- 8. Adjacent road AADT SC 45 3,000

Deficiencies:

- 1. Adequate radii for busses?
- 2. Lighting?
- 3. Convenient & accessible?
- 4. Upgrades needed?

Additional comments:

Commuter route - #4 Berkeley Santee Cooper

2 - 1 hour apart 5:55-6:55 am

2 - 2:30 apart 3:40-6:10 pm





Site #NEW



Inspected by: PT & RG

BCDCOG Park & Ride Study

Berkeley-Charleston-Dorchester Council of Governments

Location # NEW US 17 & IOP Connector Meridian Owners Association 2011 N Hwy 17 Mt Pleasant, SC 29466

843-881-6800

Description: Private land owned by condo association willing to lease

1.	Total Parking spaces	
----	----------------------	--

- 2. Is Transit Service Available?
- 3. Who is the provider?
- 4. How often?
- 5. Can parking lot be expanded?
- 6. Is there a lease?
- 7. When does the lease expire?
- 8. Adjacent road AADT <u>& 21,000 (IOP)</u>

55,900 (US17)

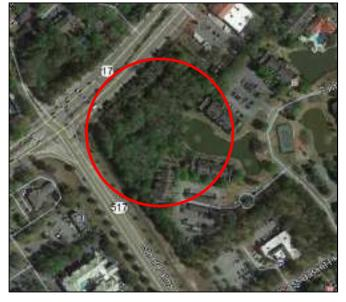
Deficiencies: Access restrictions on IOP

- 1. Adequate radii for busses?
- 2. Lighting?
- Convenient & accessible?
- 4. Upgrades needed?

Additional comments:

Property is lower than roadway and appears to be wetlands and drainage outlet for adjacent properties. Queues on IOP will likely block access from that direction.

Nearby Charleston County Civic Building may be a better location and appears to be actively used.





Site #NEW



BCDCOG Park & Ride Study

Berkeley-Charleston-Dorchester Council of Governments

Location # NEW SCE & G 3680 Leeds Avenue North Charleston, SC 29405 Survey date: Inspected by:

Description: Private land owned by condo association willing to lease

- 1. Total Parking spaces
- 2. Is Transit Service Available?
- 3. Who is the provider?
- 4. How often?
- 5. Can parking lot be expanded?
- 6. Is there a lease?
- 7. When does the lease expire?
- 8. Adjacent road AADT <u>& 21,000 (IOP)</u>

55,900 (US17)


Deficiencies: Access restrictions on IOP

- 1. Adequate radii for busses?
- 2. Lighting?
- 3. Convenient & accessible?
- 4. Upgrades needed?

Additional comments:

Unsigned lease agreement provided by BCDCOG. Land sale possible. 10 year agreement \$6,500 yearly with 3% increase per year.





Site #NEW



BCDCOG Park & Ride Study

Berkeley-Charleston-Dorchester Council of Governments

Location # NEW I 26 NB mm 202 College Park, SC Survey date: Inspected by:

Description: Private land owned by condo association willing to lease

8. Adjacent road AADT

1. Total Parking spaces

2. Is Transit Service Available? no

3. Who is the provider?

4. How often?

5. Can parking lot be expanded?

6. Is there a lease? no

7. When does the lease expire?

78,000

Deficiencies: Access restrictions on IOP

- 1. Adequate radii for busses?
- 2. Lighting?
- 3. Convenient & accessible?
- 4. Upgrades needed?

Additional comments:

Closed rest area located on NB I 26 near mile marker 202.





Site #NEW